Design and Environmental Study For







ARLINGTON AVENUE BRIDGES REPLACEMENT

Design Review Committee Meeting #3 | May 10, 2022

Purpose of Today's DRC Meeting:



- ✓ Traffic Model Results Queue Lengths
- ✓ Roadway Design Updates
- ✓ Bridge Design Updates
- ✓ Hydraulic Modeling Updates
- ✓ Utilities
- ✓ Environmental Update
- ✓ Right of Way
- ✓ Schedule

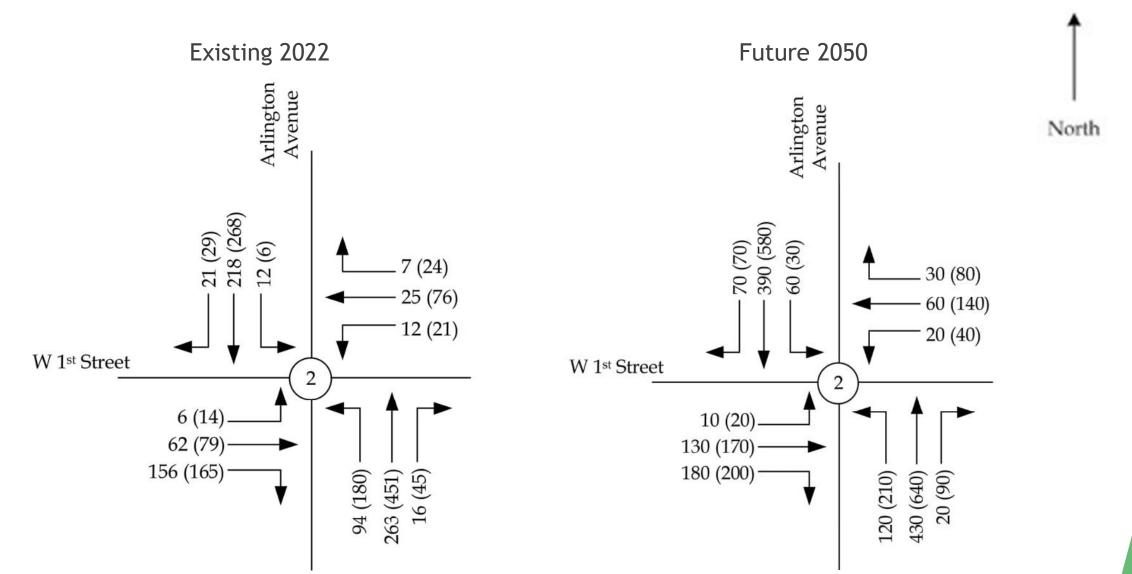


Traffic Counts

Traffic Counts Obtained March 29

Arlington Ave & First Street AM Peak Hr. (PM Peak Hr.)





95th percentile for year 2050

Queue Lengths Only (Add Deceleration, Taper Length(s))



Southbound Right

Southbound Left

queue from analysis shorter than existing maintain existing

Eastbound Right 150 ft

(Existing only 50' Built as such In 2003-ish)



Westbound

Shared Left/Thru

Northbound Left

250' (Ext. ~ 175')

Northbound Right


queue from analysis shorter than existing maintain existing ~ 175'

95th percentile for year 2050

Queue Lengths Only (Add Deceleration, Taper Length(s)) ARLINGTON







95th percentile for year 2050

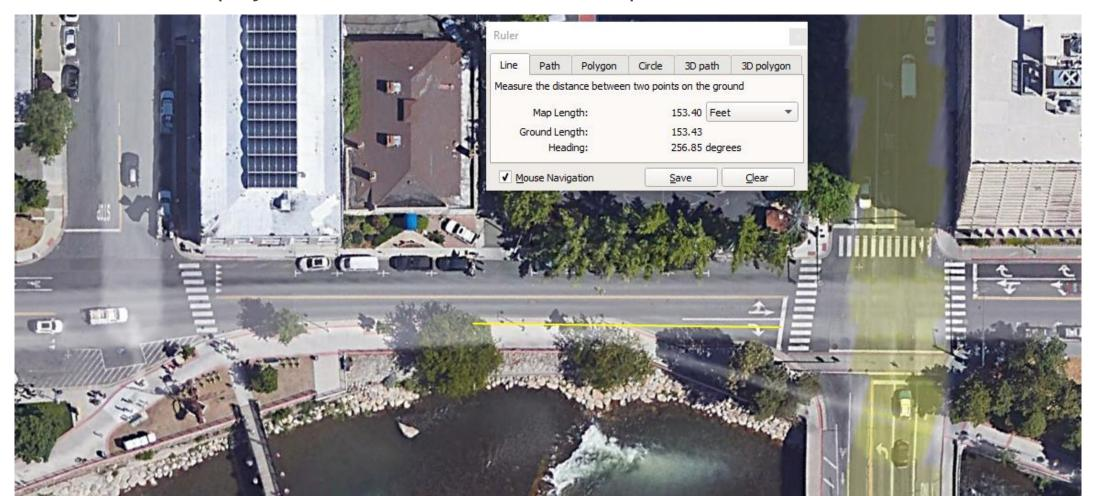
Queue Lengths Only (Add Deceleration, Taper Length(s)) ARLING



Eastbound Right

Model Results for 150 ft would require lengthening existing 50 ft turn pocket

To include in our project would Un-Do the Riverwalk Improvements done in 2003-ish



95th percentile for year 2050

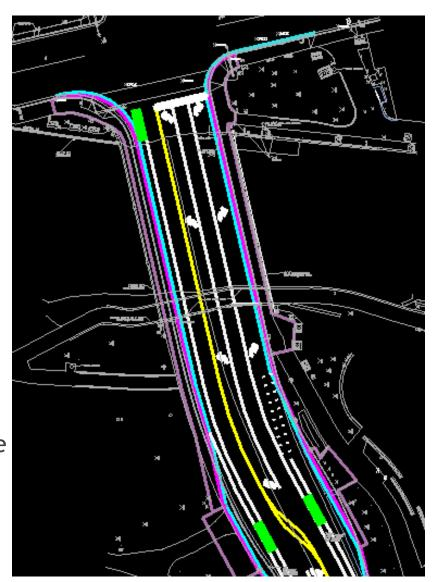
Queue Lengths Only (Add Deceleration, Taper Length(s))



Northbound Left
Design ~ 280'

Required: 250' queue min

+ 90' Stopping Sight Distance (split available with SB Lt.)



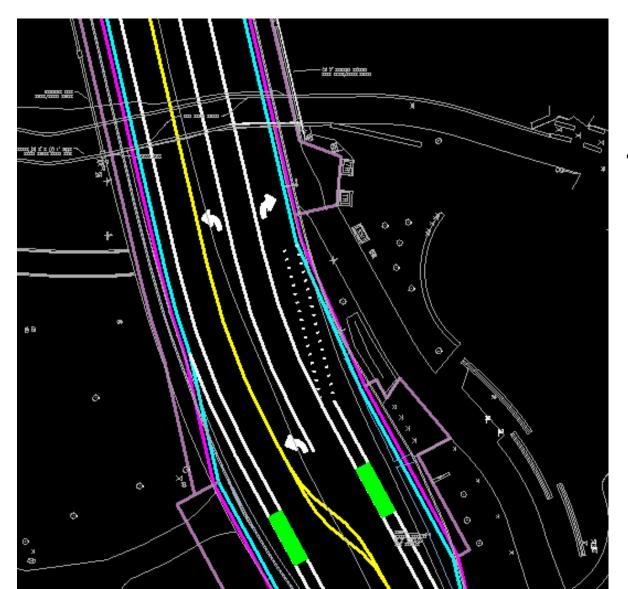
Northbound Left
Design ~ 190'

@ end of bike lane shift

Required: maintain existing 175'

Roadway: Bike Lane Transition to Sharrow





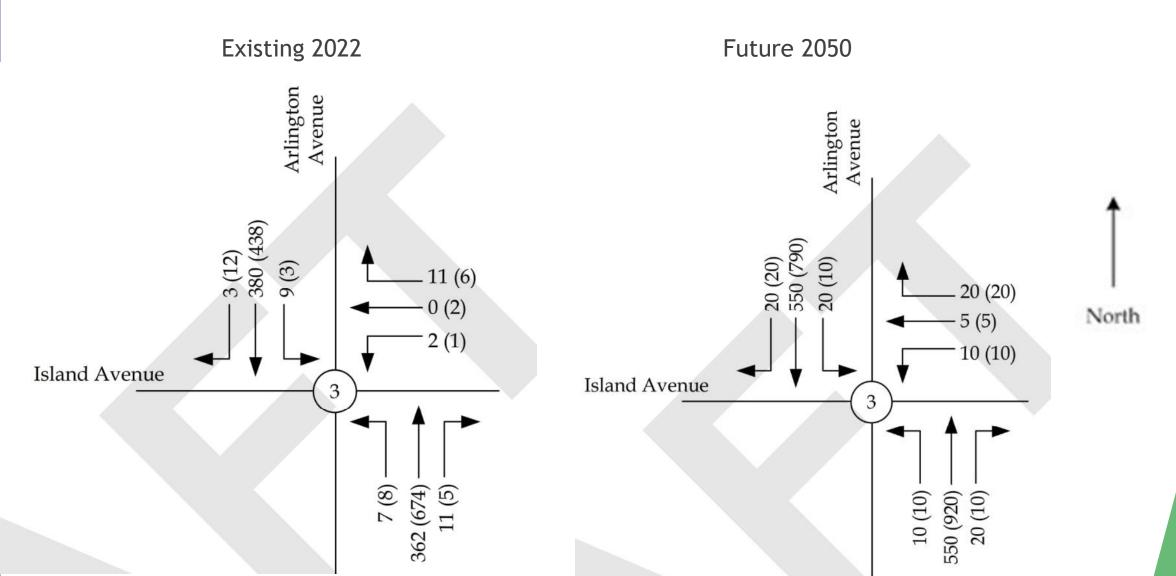
- 60' Transition
 - 5' Dedicated Bike Lane + 11' Lane to 13' Sharrow Lane

Traffic Counts

Traffic Counts Obtained March 29

Arlington Ave. & Island Ave. AM Peak Hr. (PM Peak Hr.)





95th percentile for year 2050

Queue Lengths Only (Add Deceleration, Taper Length(s))



Southbound Thru/Right

Southbound Left

50' min (maximize; split delta with NB Lt) (model doesn't account for unsignalized ped crossing)

Existing is ~ 50'

One-Way Westbound



Westbound

Shared Left/Thru/Right

Northbound Left

queue from analysis shorter than existing (Ext. ~ 75')

Northbound Thru/Right

95th percentile for year 2050

Queue Lengths Only (Add Deceleration, Taper Length(s))



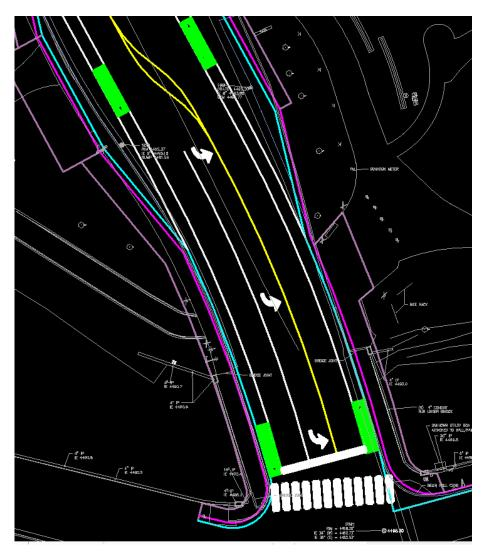
Southbound Left
Design ~ 130'

Required: 50' queue

+ 90' Stopping Sight Distance

(split available with SB Lt.)

Relocate RRFB to north side of Island Avenue



DRAFT: LOS

Table 2: Intersection Traffic Analysis Results (Delay and LOS)



	Approach/ Intersection	Delay in seconds (LOS)											
Intersection			- Existing itions		0 - Future itions) - Future itions	Year 2050 - Future Conditions					
		AM Peak Hour	PM Peak Hour	AM Peak Hour	PM Peak Hour	AM Peak Hour	PM Peak Hour	AM Peak Hour	PM Peak Hour				
Arlington Avenue and W 2nd Street (Signalized)	Entire Intersection	12.6 (B)	15.5 (B)	12.6 (B)	12.8 (B)	13.2 (B)	14.2 (B)	14.2 (B)	22.9 (C)				
Arlington Avenue and W 1st Street (Signalized)	Entire Intersection	13.7 (B)	14.5 (B)	13.9 (B)	15.3 (B)	14.3 (B)	16.7 (B)	15.1 (B)	38.2 (D)				
Arlington Avenue and Island Avenue (Stop-Controlled)	Critical Approach	12.5 (B)	17.9 (C)	13.3 (B)	20.8 (C)	14.9 (B)	26.6 (D)	20.8 (C)	59.9 (F)				
Arlington Avenue and Eloise Avenue (Stop-Controlled)	Critical Approach	11.2 (B)	12.1 (B)	11.7 (B)	12.9 (B)	12.6 (B)	14.4 (B)	13.2 (B)	18.5 (C)				
Arlington Avenue and Court Street (Stop-Controlled)	Critical Approach	18.4 (C)	26.4 (D)	21.7 (C)	38.7 (E)	28.4 (D)	99.9 (F)	40.2 (E)	> 500 (F)				
Arlington Avenue and Ridge Street (Stop-Controlled)	Critical Approach	14.7 (B)	29.0 (D)	16.4 (C)	43.0 (E)	19.9 (C)	115.9 (F)	27.7 (D)	224.4 (F)				
Arlington Avenue and Liberty Street (Stop-Controlled)	Critical Approach	18.0 (C)	37.7 (E)	22.2 (C)	77.4 (F)	36.0 (E)	219.2 (F)	124.7 (F)	> 500 (F)				
Arlington Avenue and California Avenue (Signalized)	Entire Intersection	19.9 (B)	35.3 (D)	21.7 (C)	45.2 (D)	25.7 (C)	71.6 (E)	31.7 (C)	75.6 (E)				

DRAFT: Speed & LOS



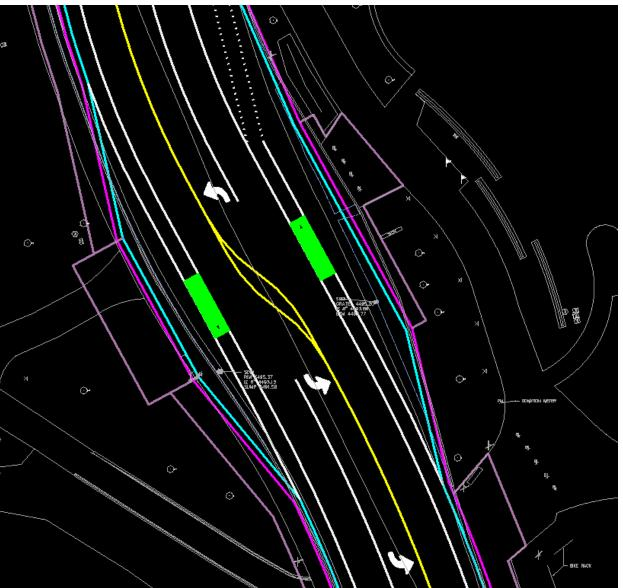
LUOJEOI

Table 3: Arterial Traffic Analysis Results (Speed and LOS)

	Arterial Speed in mph (LOS)										
Arterial		- Existing itions) - Future itions) - Future itions	Year 2050 - Future Conditions				
	AM Peak Hour	PM Peak Hour	AM Peak PM Peak Hour Hour		AM Peak Hour	PM Peak Hour	AM Peak Hour	PM Peak Hour			
Northbound Arlington Avenue between California Avenue and W. 2 nd Street	13.8 (C)	11.8 (D)	14.6 (C)	13.8 (C)	14.5 (C)	12.3 (D)	13.7 (C)	9.8 (D)			
Southbound Arlington Avenue between W. 2 nd Street and California Avenue	11.8 (D)	10.6 (D)	12.2 (D)	10.2 (D)	11.8 (D)	8.6 (E)	11.5 (D)	8.1 (E)			

Roadway: Current Design Maintenance / Transit / Loading Zones





- West side
 - 50' w/ 50' transitions
 - Transit / Maintenance Access
 - 8' SW and additional 8' staging
 - 12' lane stripe to face curb
 - Maintain depressed curb access
- East side @ Amphitheater
 - 75' w/ 50' transition
 - Transit / Loading Zone / Maintenance Access
 - 5' sidewalk adj to road
 - Maintain ext. separated path
 - 11' lane stripe to lip gutter
- East side existing maintenance access
 - Maintain depressed curb access

Maintenance Access

- Existing Access From Arlington Into Park To be Maintained
- Ensure Bus Stop amenities don't preclude access











Roadway: Prior to Road Diet



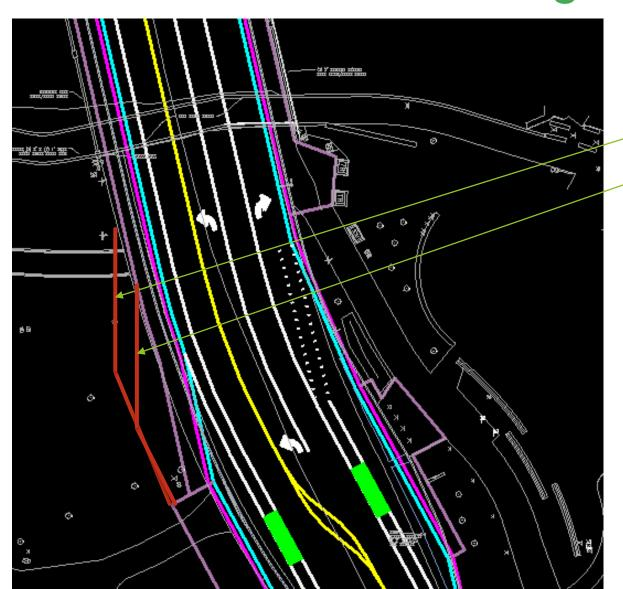
Roadway: Current



Roadway:

Provide Additional Loading Zone on West? RESTERS





- Provide Additional 50'
- or additional 25' (avoid SW connection)
 of Loading Zone / Transit Stop?
- Don't impact bridge

North Bridge Design

- North Bridge Width
- Existing SD Facilities at North Abutment
- Sharrow Lane







Roadway Discussion/Questions









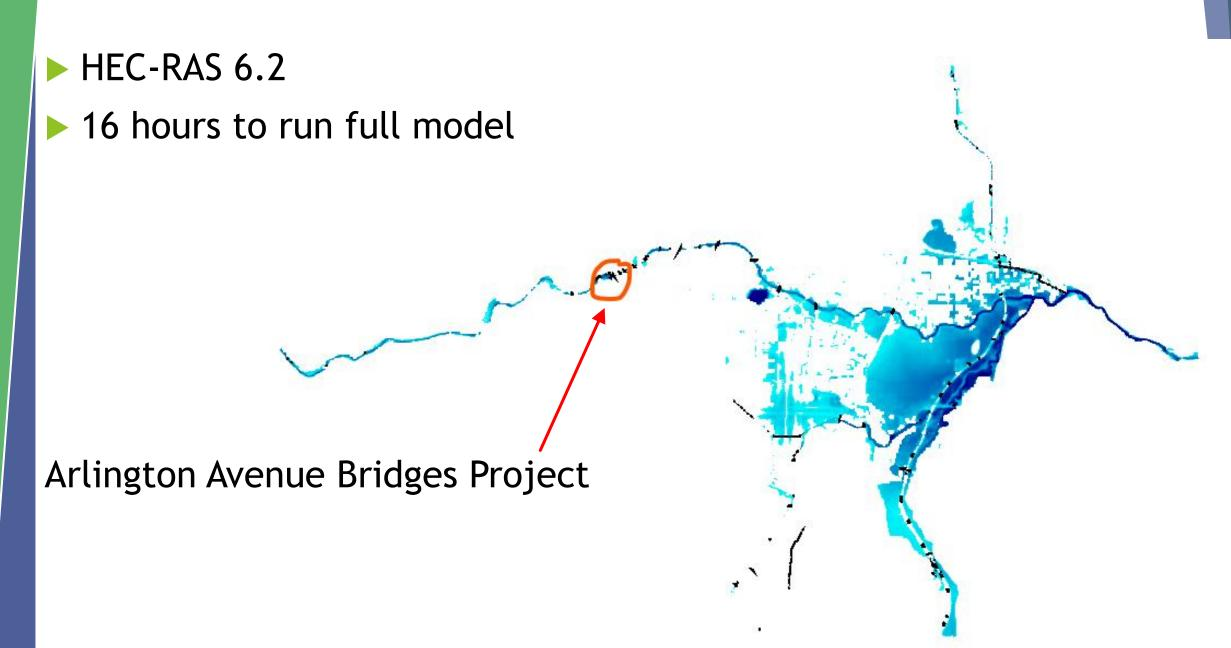
1997 Flood Arlington Avenue Looking Northwest

Photo Credit: National Weather Service



- Design Criteria:
 - ► Required to Analyze 2 events:
 - ▶ 14,000 cfs per CTWCD for 408 Permit
 - ▶ 100-year storm per FEMA requirements (City of Reno, TRFMA)

TRFMA 100-Yr Model Extents:






- On-Site Design Criteria:
 - ▶ 5-Year Storm Event
 - ► ½ Adjacent Travel Lane
 - ▶ No Pressure Flow
 - ► Minimum Pipe Size = 12-inch

► Inlets require oil/water separator as Truckee River is part of the MS4 Permit

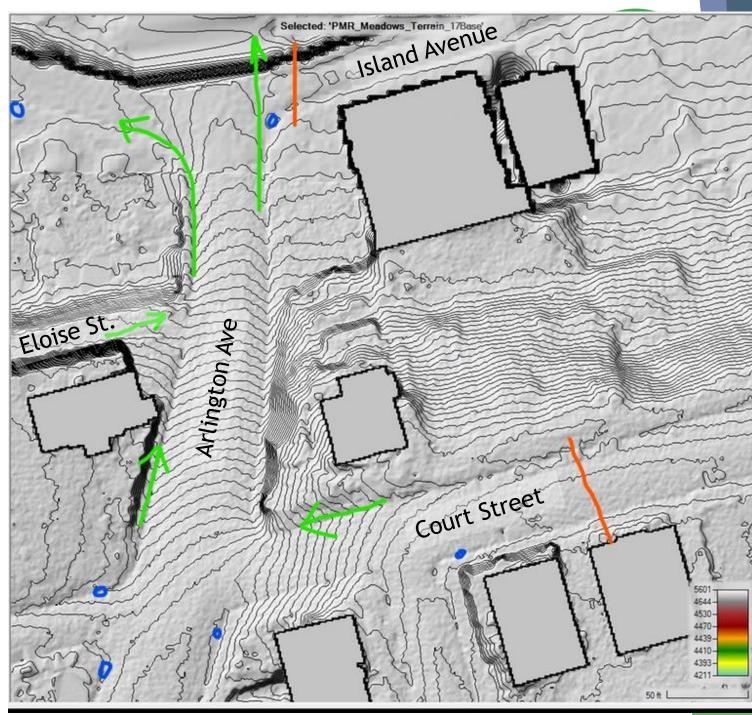
Existing Inlets

► SE corner of Arlington/Island



Key:

Blue dots: catch basins Green arrows: flow directions Orange lines: high points

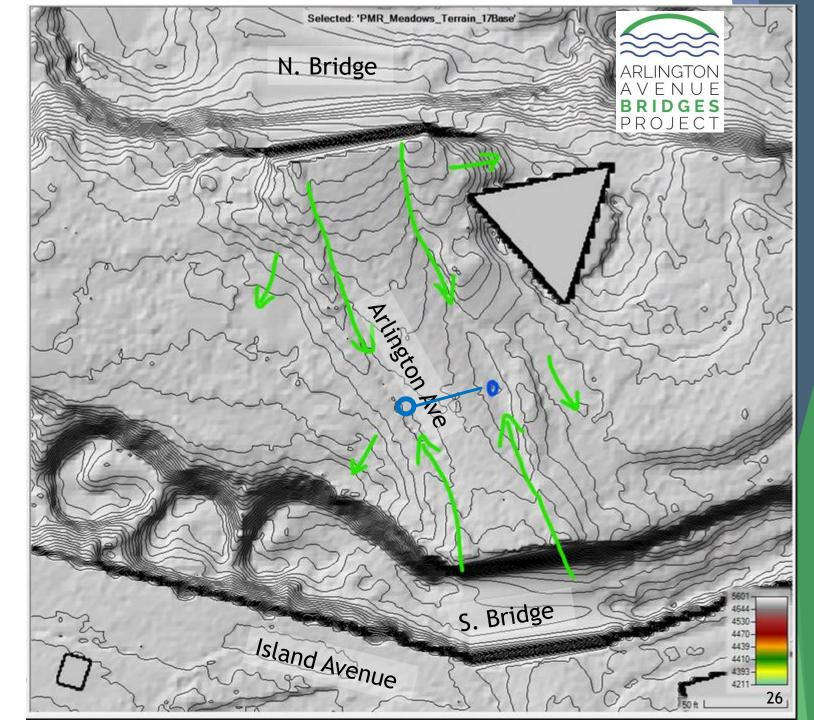


Existing Inlets

► Mid-Block Arlington Ave.

Key:

Blue dots: catch basins Green arrows: flow directions Orange lines: high points



ARLINGTON AVENUE BRIDGES PROJECT

- On-Site Drainage
 - ► Two Existing Inlets Mid-Block Arlington

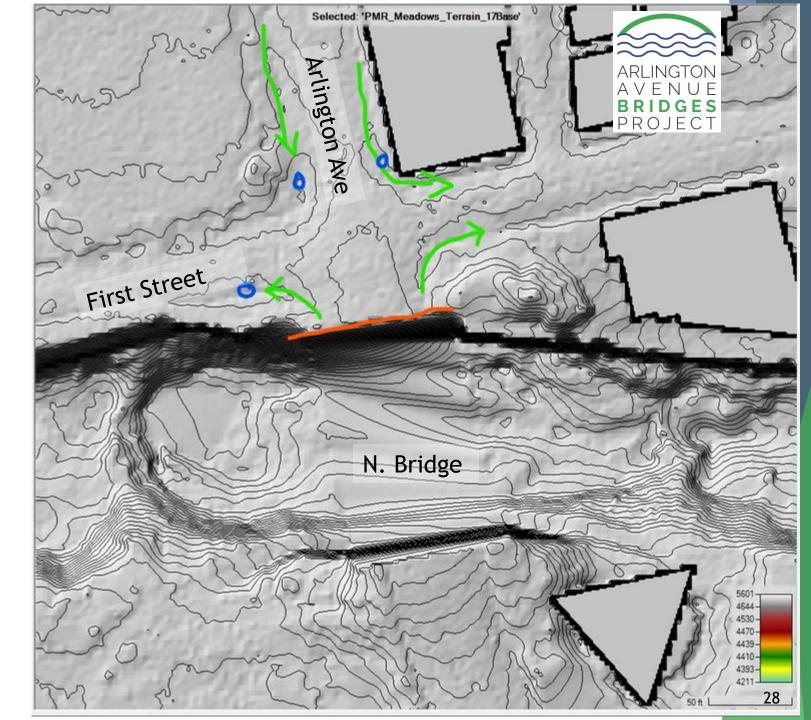


Existing Inlets

First St. / Arlington Ave.

Key:

Blue dots: catch basins Green arrows: flow directions Orange lines: high points



ARLINGTON AVENUE BRIDGES PROJECT

Existing Inlets

SW corner of Arlington Ave/First St Inlet along First Street w/in Rt Turn Lane





Existing Inlets

NW corner of Arlington Ave/First St



NE corner of Arlington Ave/First St





Drainage Report Format

TMRDM lists required drainage submittals as a Technical Study (to include a Flood Plain Study).

Exceptions subsection allows the COR to approve or modify the requirements, as appropriate.


Recommendation:

Hydraulic Design Memorandum

- * Replacement of two existing inlets mid-block Arlington
- * Hydraulic modeling for the two bridges

Open Discussion

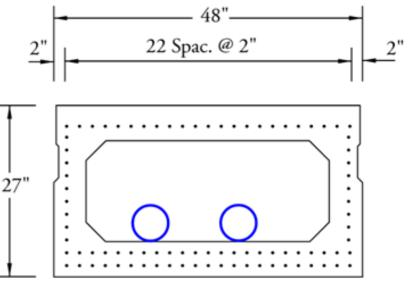




- Preliminary cross section for side-by-side PC/PS box beams
- Fabricated with conduits in the inner void space for utilities
- Access at bridge ends to push/pull utilities through
- Not subject to floatation/uplift



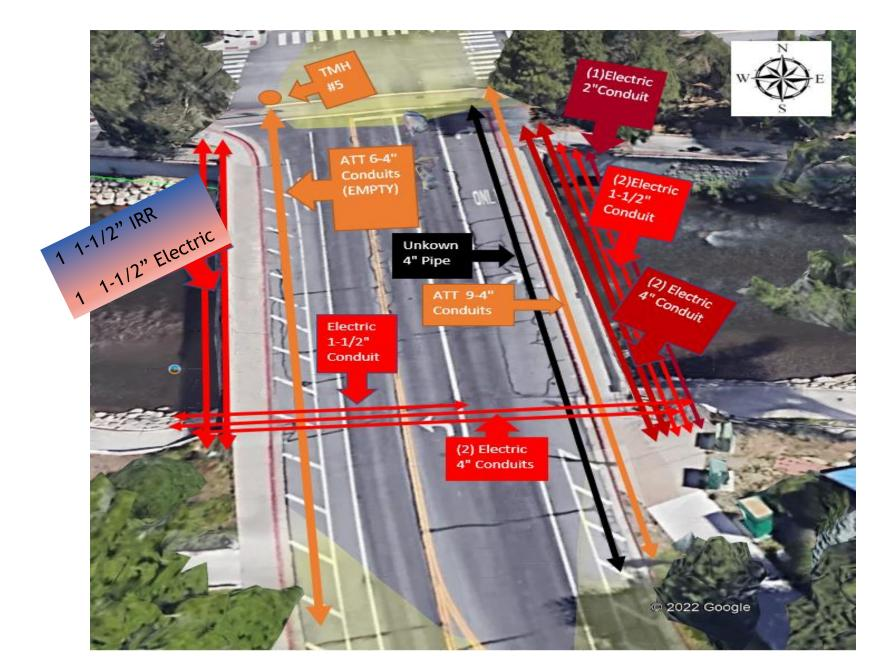




Type BI-48

North Bridge - Existing













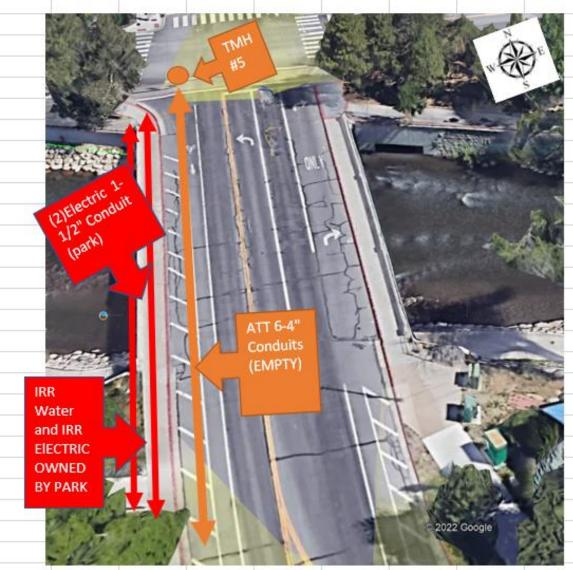
North Bridge - Existing West Side and Along Path on South Abutment





North Bridge - Existing Underneath







North Bridge - Existing West Side and Along Path on South Abutment





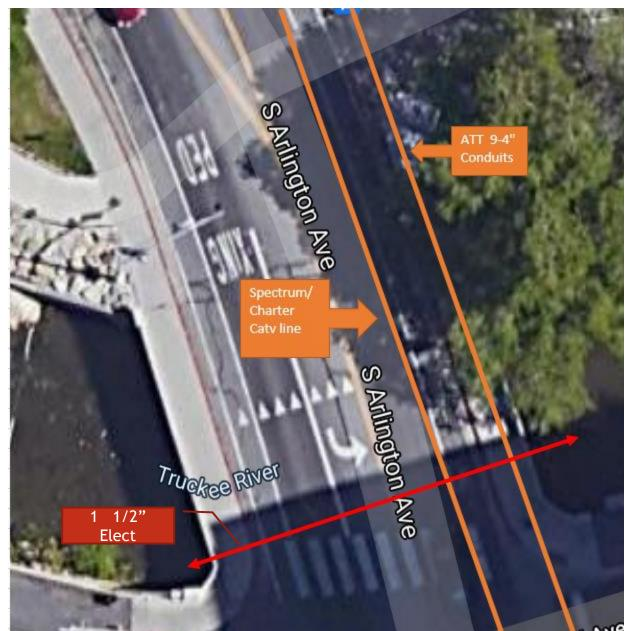
South Bridge





South Bridge





South Bridge





Environmental Updates



- Section 408 Permit
 - Geotech Boring for North Bridge Pier requires 408 Permit Submitted and Review Fees Paid
 - Overall 408 Permit Application
 - Coordination w/ NDOT for Programmatic Agreement for Section 106 (Cultural) NDOT working with Tribes
 - Section 7 (Endangered Species) Biological coordinating with Fish and Wildlife
- Section 4(f)
 - Met with City to discuss existing 4(f) facilities
 - Need to determine 4(f) applicability of whitewater park; discuss with FHWA
 - Discuss construction staging/4(f) clearance options
- NEPA
 - o preparing resource technical memos after 30% design

Right of Way

3 City of Reno Parcels

Assume Right of Entry - No Temp Easements





Project Schedule

6/27 - Submit 30% Plans to Agency 6/27 to 7/29 Agency Review Mid July – Public Meeting – In Person

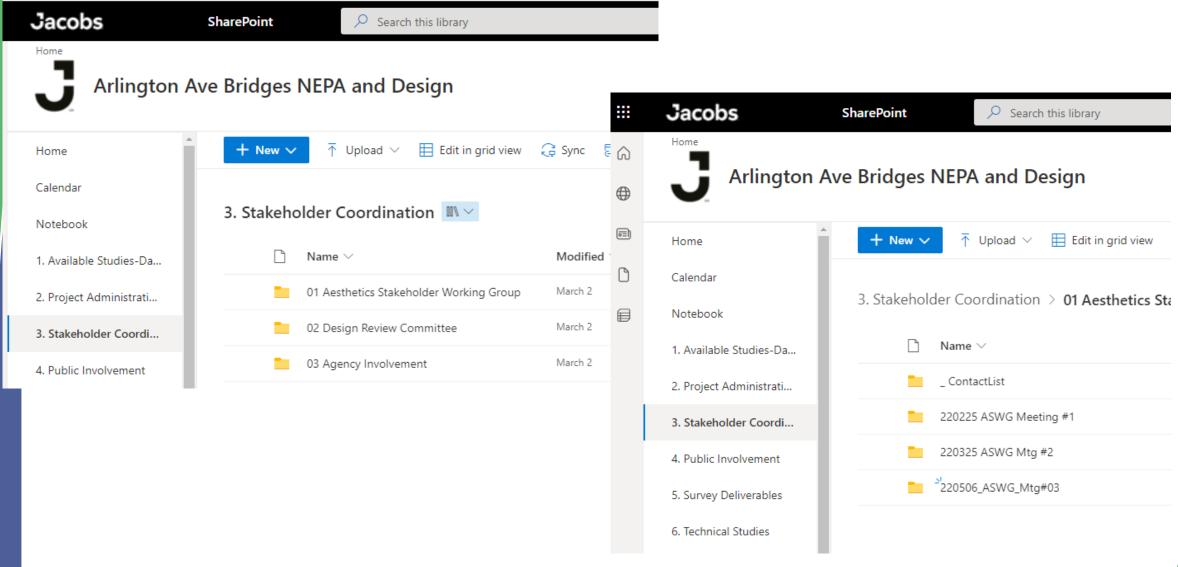


					_			_										
2/14/2022		S E		call			İ			İ							Preparation	
2/21/2022		Bathometric St Drone Fligh	Update Existing	Geotechnical	Design Criteria							ASWG #1 - Review of Modern Art Deco Consensus - All Ideas w/in theme		Memo			Record	
2/28/2022			Hydraulic Model	0			Scoping										Public Mtg #1	PEL -> NEPA, Project Kickoff, Aesthetic Choices Intro
3/7/2022				Review Geotech Report	Alignments & Typ Section						DRC Mtg - Review Design Criteria; Existing Hydro Model Results							
3/14/2022		ž (iheet Layout											30-Day Public Presentation Open	
3/21/2022		n Report			Bridge / Roadway Profile Coordination			Coordinate with CTWCD to discuss	Coordinate with USACE discuss submittal regs			ASWG #2 - Ideas and Discussion					For Comments	
3/28/2022		ig.	Proposed Hydraulic															
4/4/2022		9	Model Results					project			DDCM: M:		MEETING					
4/11/2022		Design ridge Type Sel			Coordination			oj. aulio roject			DRC Mtg - Maintenance Access To River; South Under Bridge							
4/18/2022		ge g						Hydr fron 12. P						Memo	Memo M	emo		
4/25/2022		% D Brid			Onsite Drain,			Areas, 4. P sedech, 8. 10. Vegeta sturbance, dnation, 1				ASWG #3 - Finalize 3 choices for 30%						
5/2/2022		윤활			Elect, Utilities,											¥	'enue Reservation	RTC remodel will be complete
5/9/2022		30% Concepts, Br			Etc.			chements: es, 3. Proj Plans, 7. G an Methods, Chamel Di gency Coor			DRC Mtg - All Discipline Discussion							
5/16/2022		etic C				Plan		facher Jses, oj Pla fon M er Chi				•						
5/23/2022		sthet		Drainage	Quantities,	Sheet		E E E E E E										
5/30/2022	Memorial	Aest		Report	Cost Estimate	Drafting	Design Impacts to	Adj. Li.								F	Public Mtg Notices	
6/6/2022		e	Submittal Draft Internal QC	PCSG Revi		ļ	SHPO	19,2.7 ty Ow is, 9.	Coordinate with USACE discuss		DDC M							
6/13/2022 6/20/2022			Final Drafting	PUDG Revi	Develop Build-	ļ	JOHN TO THE STATE OF THE STATE	. Ma opert alysi ruba	submittal regs.	ļ	DRC Mtg			Memo			Presentation	
6/27/2022			Submit 30%		A Bridge		·	5. Ph cd An dississing	······································				MEETING	riemo			Preparation	
7/4/2022	4th July		2401111110071					1. Va filmpa noval edufe		İ						ln-l	Person & Recorded	1
7/11/2022		ney						Conc.			DRC Mtg					Li	ive - Public Mtg #2	Aesthetics Vote, Build-A-Bridge, Bridge Type Selection Results;
7/18/2022		Agency Review	Constructability, Risk, Value Eng. Workshop 30% Comment Review Meeting					Submit 408 Pe	e Prepare PCN Submittal									
7/25/2022																	30-Day Public	
8/1/2022																	Presentation Open	
8/8/2022											DRC Mtg						For Comments	
8/15/2022		[
								-				<u> </u>						

Housekeeping

SharePoint Site for Meeting Notes, Etc.









jtortelli@rtcwashoe.com













Building A Better Community
Through Quality Transportation.
rtcwashoe.com





















